

Academy of Research Methodologies

Mapping and Drone module

Lesson 1: Introduction to GIS systems

Geourbanistica

Planning and Management of Tourism Systems

Text Sciences and Culture Enhancement in the Digital Age

Dott. Umberto Fede

Dott. Edmondo Pietrangeli

Università degli Studi di Bergamo, sede di Via Salvecchio, 19

GEOGRAPHIC INFORMATION SYSTEM (GIS)

Geographic information that deals with the TERRITORY



Georeferenced data (coordinate)



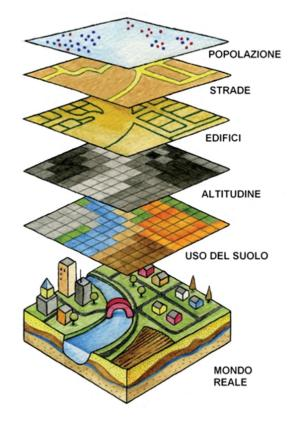
GEOGRAPHIC INFORMATION SYSTEM (GIS)

A GIS is a system based on a digital data archive containing various types of information regarding the territory of interest, useful for carrying out analyses and producing cartographic representations.

SISTEMA INFORMATIVO TERRITORIALE (SIT)

to acquire to store to organize to catalog to modify to rework to integrate to return the data

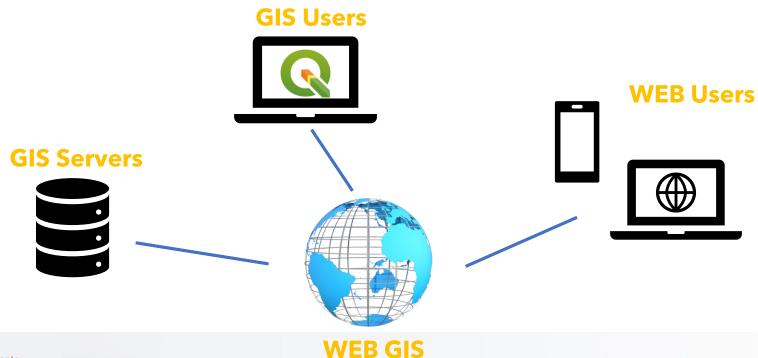
LAYERS



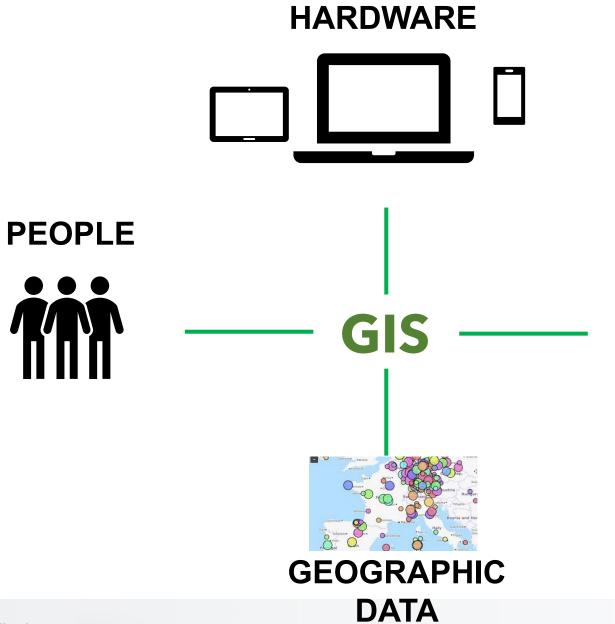


a WEBGIS

it's a online plublished GIS





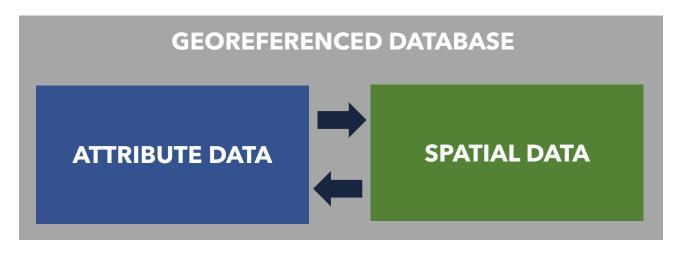


SOFTWARE





(georeferenced database)

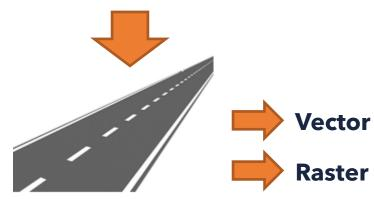




Name: A14

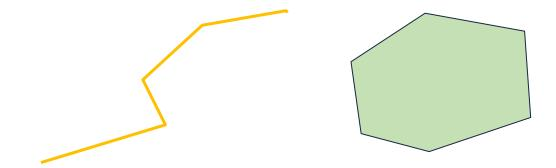
Lenght: 743,4 km

Type: Highway

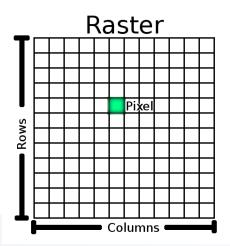


Two models of data format

- Vector



- Raster





Vector model: database (attribute data)

15

19

5000

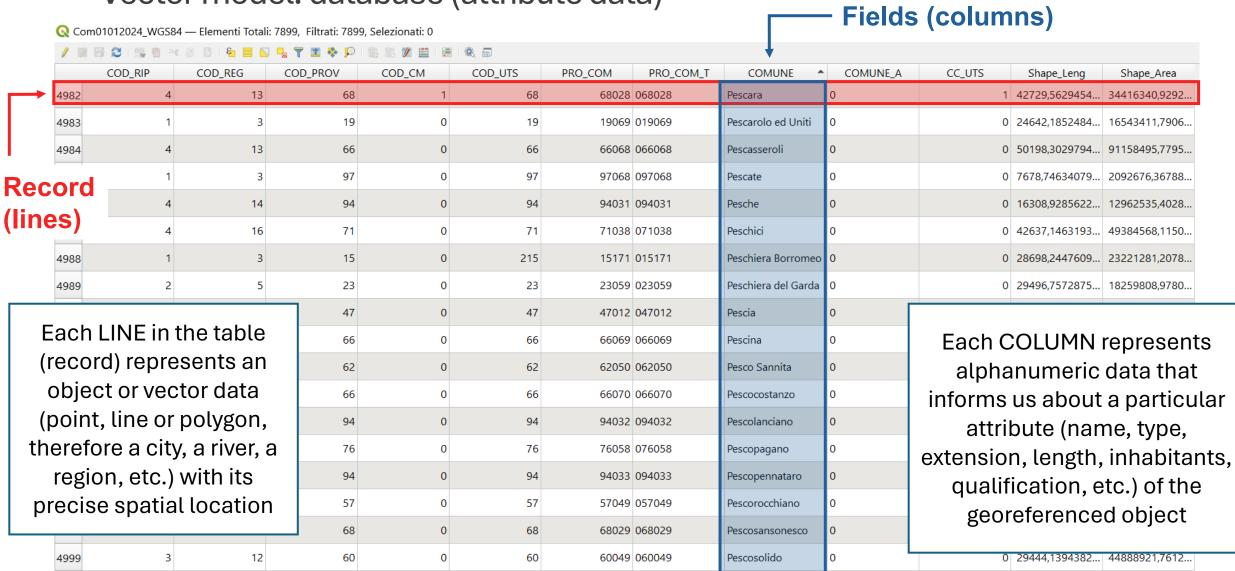
5001

0

0

215

19



15172 015172

19070 019070

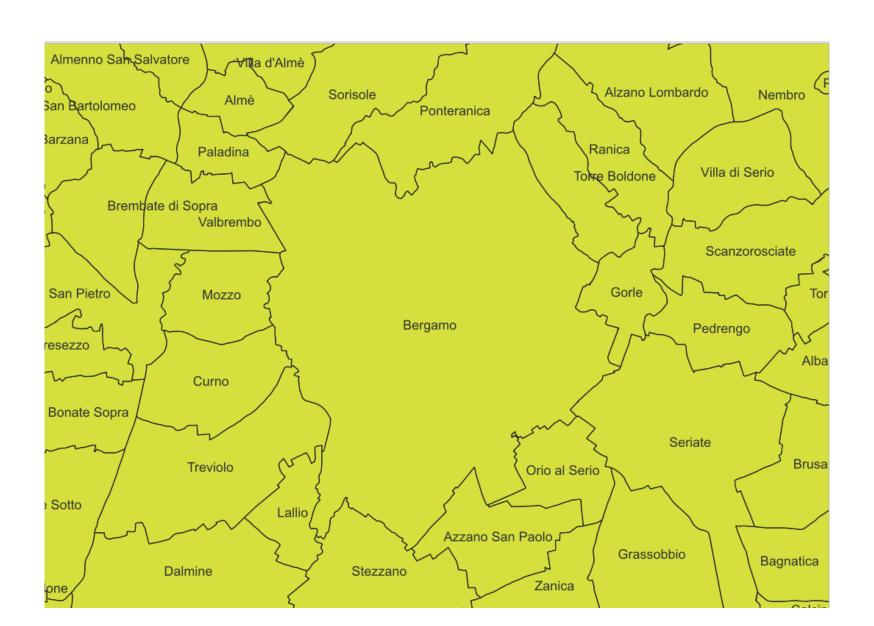
Pessano con Borna...

Pessina Cremonese 0

0 16180,3492204... 6662670,77075...

0 31174,0297975... 22016666,6900...

Vector model: geometry (spatial data)



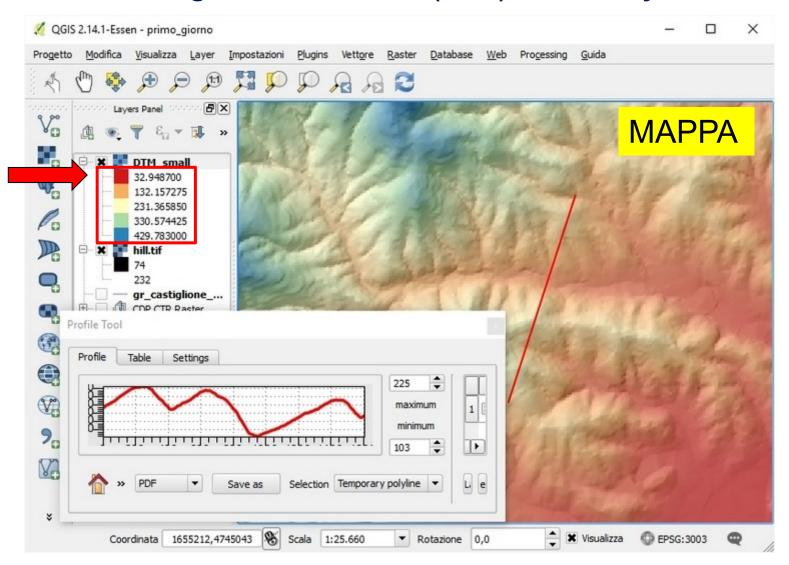
Raster model: geometry (spatial data)



Raster model: geometry (spatial data)

Digital Terrain Model (DTM) -> altimetry

Attribute data: every pixel contains data about altitude



GEOGRAPHIC DATA

DATA: what is stored in the database; recording the description of any characteristic of reality which however requires interpretation to produce knowledge.

INFORMATION: what is recalled from the database; result of the interpretation of the data which involves the change in the subject's knowledge.



2. Tools: the QGIS software



to download QGIS go to www.qgis.org





Ottieni l'installatore o i pacchetti per il tuo Sistema Operativo e leggi l'elenco dei cambiamenti.

Crea, modifica, visualizza, analizza e pubblica informazioni geospaziali su Windows, macOS, Linux, BSD e dispositivi mobili

Per il tuo desktop, server, nel tuo browser web e come librerie per sviluppatori

Scarica adesso

Supporta QGIS

https://qgis.org/it/site/#myCarousel










































Scarica QGIS per il tuo Sistema Operativo

I pacchetti binari (installatori) possono essere scaricati da questa pagina.

La versione attuale di QGIS è la 3.36.1 'Maidenhead' ed è stata rilasciata il 22.03.2024.

I repository a lungo termine attualmente offrono QGIS 3.34.5 'Prizren'.

QGIS è disponibile per Windows, macOS, Linux, Android e iOS.

DOWNLOAD DELLE INSTALLAZIONI

TUTTE LE VERSIONI

SORGENTI



The shapefile is the standard for vector data -> it allows interoperability between different software

A shapefile is not made up of a single file but of a group of at least 3 files: **.shp, .dbf, .shx**

The absence of one of .shp, .shx or .dbf files prevents the shapefile from opening in GIS software

Nome	Ultima modifica	Tipo
▼■ Province_2017	10/04/2017 15:28	File DBF
Province_2017.shp	10/04/2017 15:28	File SHP
Province_2017.shx	10/04/2017 15:28	File SHX

Nome	Ultima modifica	Tipo
Province_2017	10/04/2017 15:28	File DBF
Province_2017.shp	10/04/2017 15:28	File SHP
Province_2017.shx	10/04/2017 15:28	File SHX

Nome	Ultima modifica	Tipo
▼ Province_2017	10/04/2017 15:28	File DBF
Province_2017.shp	10/04/2017 15:28	File SHP
Province_2017.shx	10/04/2017 15:28	File SHX

Nome	Ultima modifica	Tipo
Province_2017	10/04/2017 15:28	File PRJ
Province_2017.sbn	10/04/2017 15:28	File SBN
Province_2017.sbx	10/04/2017 15:28	File SBX
Province_2017.cpg	10/04/2017 15:28	File CPG
Province_2017.shp	10/04/2017 15:28	Documento XML

Nome	Ultima modifica	Tipo
Province_2017	10/04/2017 15:28	File PRJ
Province_2017.sbn	10/04/2017 15:28	File SBN
Province_2017.sbx	10/04/2017 15:28	File SBX
Province_2017.cpg	10/04/2017 15:28	File CPG
Province_2017.shp	10/04/2017 15:28	Documento XML